# Westchester RiverWalk Connection





#### Westchester Riverwalk Connection



RiverWalk Transit Connector




### Options in the Feasibility Study

- 2,900'-longwaterfrontesplanade alongriver
- Two Metro-North
   Railroad crossings
   at former signal
   bridge and Van
   Wart Node
- Path connects to the Van Wart neighborhood and Lyndhurst
- Path access to waterfront peninsula with overlooks
- Potential waterfront overlooks/fishing piers




## Enhanced Access: Tarrytown Station & Westchester Riverwalk Connection










### ADDRESSES SEVERAL PROBLEMS WITH ONE INITIATIVE

- Fills "missing link" in Westchester RiverWalk
- Provides transportation alternatives Connects
   RiverWalk with Shared Use Path
- Increases riverfront access
- Connects people with nearby historic sites
- Provides for exercise and active recreation
- Consistent with Tarrytown's draft LWRP
- Supports the Mid-Hudson Regional Economic Development Council's LIVE, WORK and PLAY strategy
- Creates a direct connection between <u>Tarrytown</u>
   <u>Station</u> and Lyndhurst, Sunnyside, the Old Croton
   Aqueduct State Historic Park, homes, apartments, and businesses along Route 9, and the Shared Use Path





Westchester RiverWalk Connection, Tarrytown, NY

KaN Landscape Design

#### Westchester Riverwalk Connection

### Walking distance from Tarrytown Station to:


Westchester Landing/SUP (225k/yr) 303 Broadway (197,764 sf) The Quay (89 units) Irving Neighborhood (40 homes) Lyndhurst (90k visitors/yr) Sunnyside Rockland County via SUP

20 mins
25 mins
30 mins
20 mins
30 mins
50 mins
90 mins





### Signal Bridge Replacement





### Westchester Riverwalk Connection: Recent Progress





### Westchester Riverwalk Connection





### Westchester Riverwalk Connection: Next Steps





# Westchester RiverWalk Connection





